


# SONOBOT 5 AUTONOMOUS HYDROGRAPHIC SURVEY VEHICLE

PRODUCT INFORMATION GUIDE



# EVOLOGICS SONOBOT 5: MODULAR DESIGN FOR A WIDE RANGE OF APPLICATIONS

### High-precision measurements and recordings

- different GNSS-options available (DGPS with/without RTK, laser tracking over a total station as well)
- Sonars: single-beam echosounder, multibeam echosounder, side-scan sonar (in variable configurations according to customer needs)
- · HD camera for navigation support, photo- and video recordings

# Flexibility

- Rapid system deployment, excellent maneuverability and area coverage thanks to powerful and efficient drives
- Special system software for planning, execution and evaluation of the survey
- Communication over a redundant mesh network enables work with/without a WLAN station, including integration of additional modules (laser tracking) without any configuration effort

### Versatility

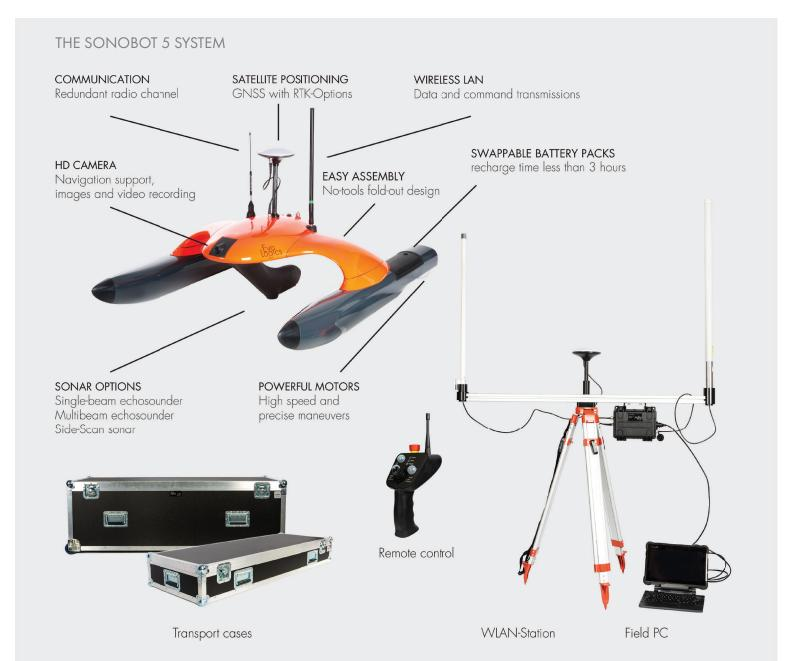
- · Autonomous and radio controlled operation modes
- · Direct Wi-Fi communication with redundant link or GPRS/UMTS
- · Mission planning includes settings for sonar parameters
- · Configurable data output

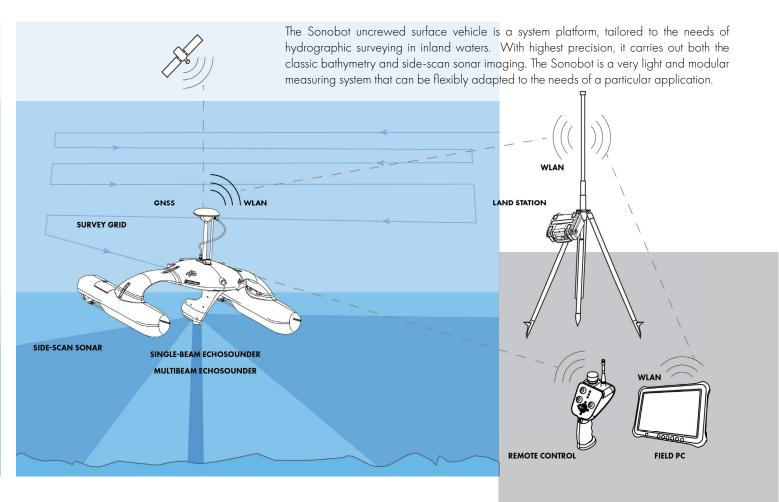
#### Robustness

- Built from seawater-resistant robust materials (basalt laminate, stainless steel, plastic)
- · Suitable for operations in industrial waste waters
- · PC for field operations
- · On-board data logging, wireless transmissions on demand
- · Transport case, suitable for air transport

# Easy handling

- · Assembly completely without tools
- · Can be handled by a single person
- Fits into a car trunk compartment for transport





Autopilot-integrated measuring system and a dedicated software package enable highly effective deployments of the Sonobot system.

The Sonobot is primarily used for 3D mapping, estimations of water body volumes, to determine sediment inputs or displacement of sediments. As an autonomous system, the vehicle can reveal changes in the shipping routes over time. It can be used to detect objects that pose a safety threat to people and infrastructure.

During search operations, objects and people can be located quickly: the vehicle enables targeted recovery work, reducing time and effort for rescue personnel and divers.

#### **NEW: OBJECT RECOGNITION**

Object recognition is an advanced new feature for Evologics Sonobot: the Al-based system is an extra module that runs directly onboard the vehicle and analyses raw sidescan sonar or video camera output.

Objects of interest are detected and visually highlighted in the operator's control software onshore - all live during the mission

A cloud-based ecosystem around the new OR system provides users with regular updates and new detectable object classes. It also allows uploading user datasets for the system to be trained for new object types upon request.





# Hydrographic surveys

 Bathymetry and seafloor imaging in ports, harbors and inland waters

#### Search and recovery

 Locating objects, such as archeological artifacts, wrecks, missing persons etc

# Survey missions

 Exploring shallow waters, natural reserves, flooded, restricted or hard-toreach areas

#### Monitoring

Regular examinations of underwater infrastructure

#### Security

 Special versions for maritime and seaside security missions available upon request

# SPECIFICATIONS AND CONFIGURATION OPTIONS

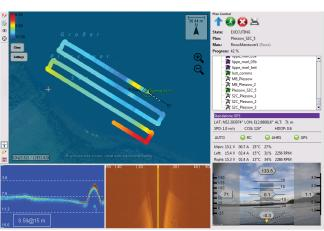
# DESIGN AND DIMENSIONS

| VEHICLE TYPE          | Catamaran  |
|-----------------------|--|
| DIMENSIONS            | Height: 805 mm (construction)<br>Width: 920 mm<br>Length: 1300 mm  |
| DRAFT                 | 120 mm (propeller over keel line) with weed guard  |
| WEIGHT                | < 27 kg  |
| TRANSPORT             | complete system in one transport case, fold-out no-tools assembly  |
| IP RATING             | IP 68 for all system components  |
| SYSTEM COMPONENTS     | Sonobot USV, field-PC with software, remote control, WLAN-station with tripod and antenna  |
| OPERATION             |  |
| COMMUNICATION         | Mesh-network 2,4 GHz WiFi and 868 MHz redundant (915 MHz available) enable permanent control for real-time navigation and measurement data collection  |
| WLAN RANGE            | Up to 1,5 km (with omnidirectional antenna), up to 2,5 km (with directional antenna)   |
| OPERATING RANGE       | >30 km at 1 m/s speed in water   |
| SURVEY SPEED          | 0.5 to 1,5 m/s, maximum speed 5 m/s  |
| OPERATING TIME        | Up to 9 hours with one battery pack, additional battery packs available  |
| WIND/ WAVES           | up to 5 Bft without breaking waves   |
| CONTROL               | Manual control and map-based navigation, autopilot for autonomous operation, Radio-Silent Mode   |
| SONARS                |  |
| ECHOSOUNDER           | Evologics broadband single-beam echsounder 200 kHz - standard; 80 kHz and 400 kHz options available  |
| SIDE-SCAN SONARS      | Evologics 700 kHz with integrated 1 MHz echosounder - standard;<br>300 kHz, 900 kHz and 1,2 MHz side-scan sonar options available  |
| multibeam echosounder | <b>EvoLogics Multibeam</b> (Norbit inside): dual GNSS and INS positioning and motion control, up to 130° swath, 256 beams at 1.45° x 1°, over 200 m range, up to 50 Hz ping rate, compatible with Norbit data collection tool; IMAGENEX 270 kHz optional |
| POSITIONING           |  |
| GNSS                  | 432 channels, frequency bands: BDS B11/B21, GPS L1/L2, GLONASS L1/L2, Galileo E1/E5b, QZSS L1/L2, RTK position accuracy: horizontal 0.8cm + 1ppm, vertical: 1.5cm + 1ppm   |
| RTK                   | Reference service over GSM/LTE or Base/Rover, EGNOS  |
| TOTAL STATION         | Mirror reflector and total station for positioning without GNSS optionally available   |
| FIELD-PC/SOFTWARE     |  |
| RUGGED TABLET         | Robust, bright, long battery life, with pre-configured software  |
| SOFTWARE              | Software and GUI are designed for working with the Sonobot and are also available without a PC   |
| CAMERA                |  |
| FRONT-VIEW CAMERA     | Fully integrated HDTV network camera with data storage for photo- and video recordings.  Underwater camera option available  |
| TRANSPORT             |  |
| CASE                  | Robust case for long-term industrial use   |
| OUTER CASE DIMENSIONS | 1532 × 585 × 514 mm  |
| TOTAL SYSTEM WEIGHT   | appr. 60 kg  |

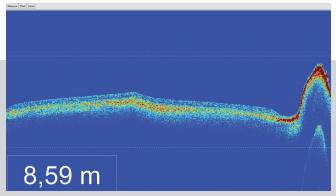
For pricing and configuration information contact us at sales@evologics.com or call +49 30 4679 862 - 0 Specifications subject to change without notice. e Evologics GmbH - April 2023



MISSION PLANNING
The measurement grid



**DURING THE MISSION**Bathymetry and Side-scan sonar live view




**DURING THE MISSION**The depth profile live view



DURING THE MISSION


Camera view



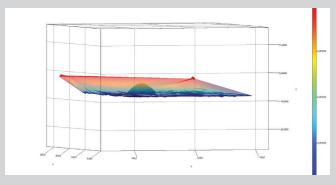
DURING THE MISSION Side-scan sonar live view



MISSION RESULTS Side-scan sonar image



MISSION RESULTS
Bathymetry in 2D



MISSION RESULTS
Bathymetry in 3D

